

## FLOODING OF ESTUARINE MARGINS: PROBLEMS, PROCESSES AND PREDICTIONS

André Fortunato





## Outline

#### The problem

why should we care about the inundation of estuarine margins?

#### The processes

what drives the inundation of estuarine margins?

### The predictions

can we forecast the inundation of estuarine margins?

### Closure

take-home messages



# The problem: vulnerability and hazard

- Many large cities are close to estuaries and thus vulnerable to estuarine inundations:
  - World: Tokio, Shanghai, São Paulo
  - Europe: London, Istanbul, Hamburg
  - Portugal: Lisbon, Oporto, Vila Nova de Gaia
- Climate change is increasing the hazard through:
  - Sea level rise
  - Growing storminess in many parts of the world (Muis et al., 2023)
  - Increasing variability of the river flow




## The problem: example of the Tagus estuary





## Historical events

26%: probability of occurrence of at least one inundation event in the margins of the Tagus estuary in a year





#### February 15, 1941

Rilo et al., 2017

Severe human (28 casualties, 14 injured, 125 evacuees) and material damage

#### February 27, 2010

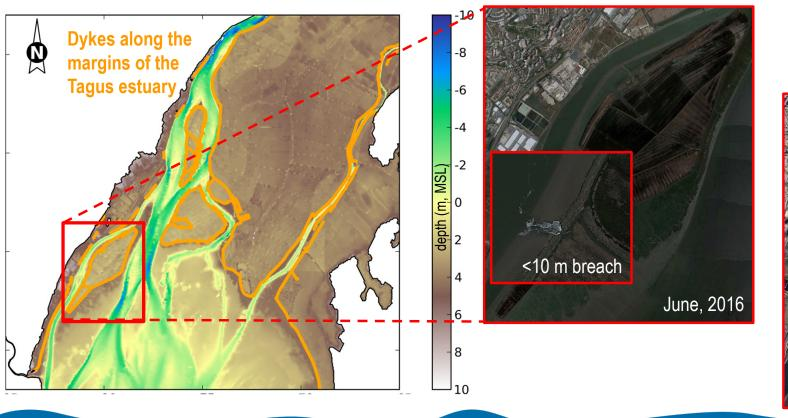
Material damage along the estuarine margins (walls, sidewalks and urban furniture)

Material damage in houses and shops, road cuts (Seixal historic center)

Damage and overtopping of dykes and inundation of agricultural land (Lezíria Grande VFX)

Interruption of the traffic in the North railroad

## Impacts on the estuary

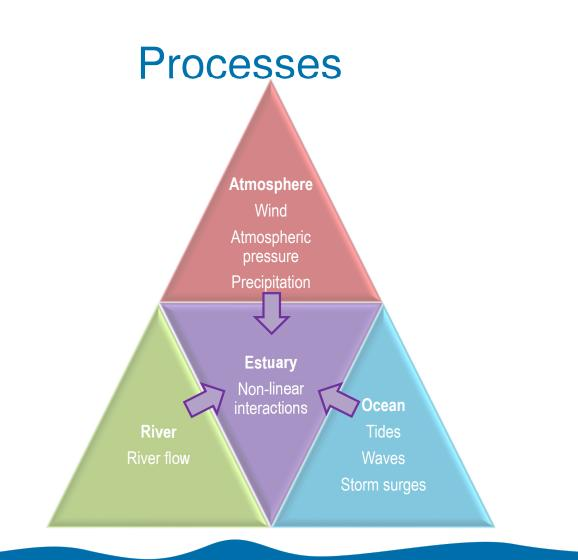






# Impacts in the estuary

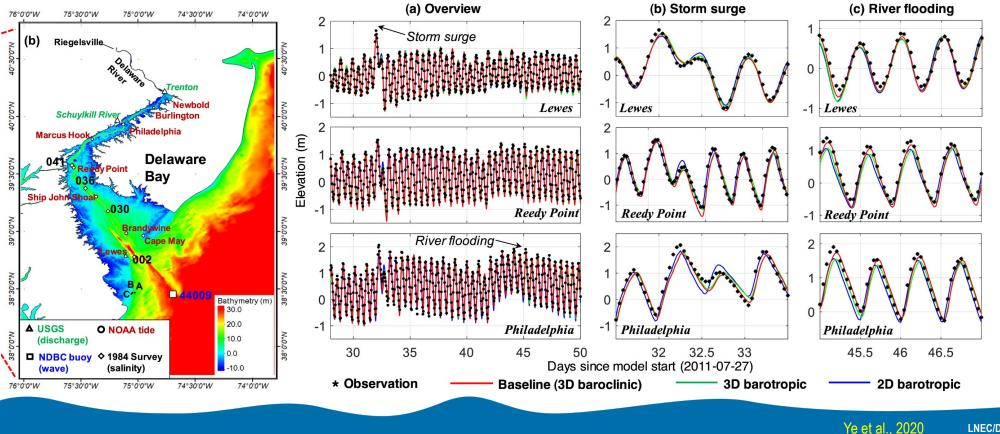
- Raising all existing sea defenses to keep up with sea level rise may become impossible
- Some inundations may become permanent as the estuary reclaims formerly dry land
- Some estuaries will witness dramatic changes:
  - Increasing salt intrusion
  - Higher tidal prism and inlet deepening
  - Changes in residence times and water quality
- These issues should be anticipated so that timely action is taken





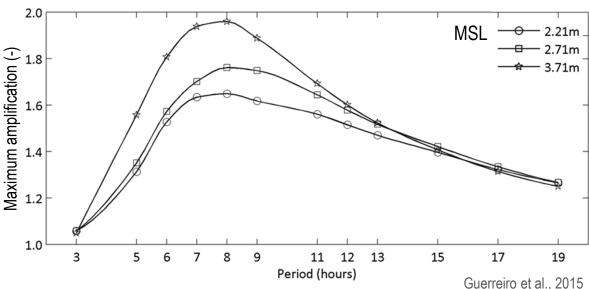


## Interaction between river and ocean forcings: importance of baroclinicity on extreme water levels



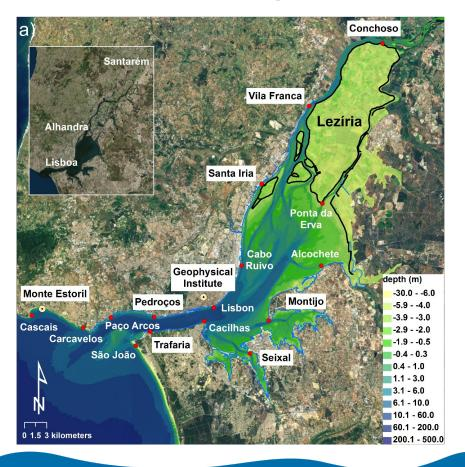
Interaction between MSL and tides: importance of resonance on tidal amplitudes

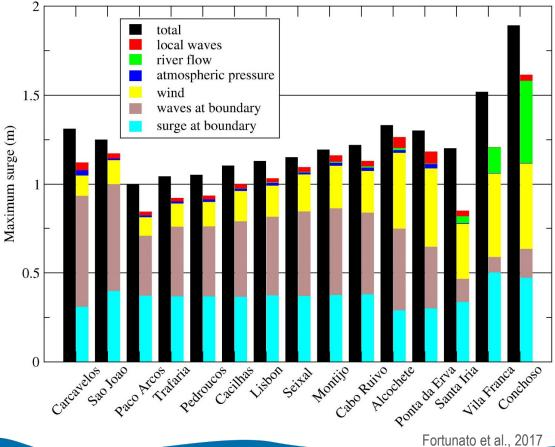
- The Tagus estuary has a resonance period of about 8 hours
- Semi-diurnal tides are amplified by resonance inside the estuary
- SLR will increase the amplification of semi-diurnal tides by resonance.
- Hence, the effect of SLR on extreme water levels will be higher than a linear approach would suggest





## Dominant processes in the Tagus estuary



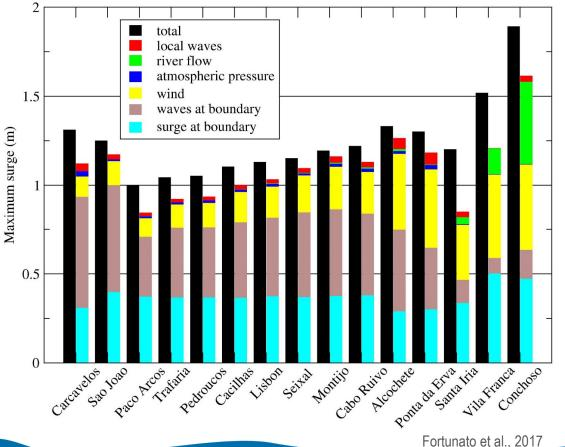


Fortunato et al., 2017



## Dominant processes in the Tagus estuary

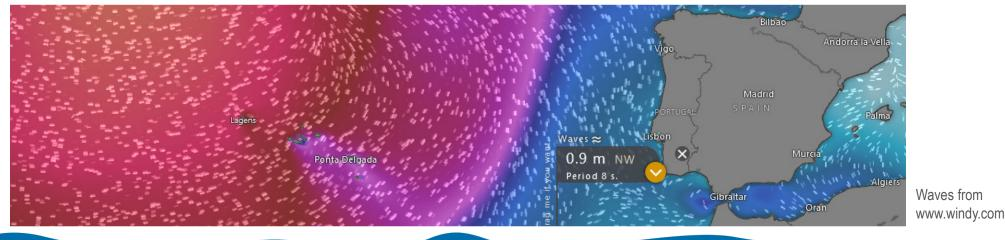
- The ocean surge plays an important role and propagates far into the river
- The (ocean) wave setup also plays an important role and affects the whole estuary
- Local winds are important in shallow regions
- The effect of the river flow is restricted to the narrow portion of the estuary
- The effect of local waves is negligible
- Portuguese legislation (Portaria 336/2019) should be reviewed





# Large-scale predictions

- Global and regional forecasts of ocean dynamics are routinely produced by national and supra-national organizations (NOAA, ECMWF, IPMA, etc.)
- Large-scale accurate forecasts of waves, tides, or surges are produced a few days in advance and are used for civil protection, harbor operation, etc.
- Copernicus forecasts peak water levels in European coasts with a 10% underprediction (Apecechea et al., 2023)





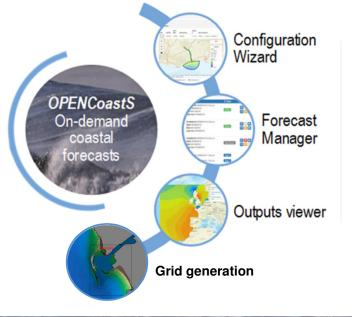
## Predictions at estuarine scales

- National and supra-national products are often unsuited for the small estuarine scales and inundation
- Small-scale predictions have more stringent requirements:
  - More complex physical processes (e.g., wave-current interactions, wetting and drying)
  - Small-scale data (e.g., bathymetry), usually unavailable in public repositories
  - Higher and spatially varying grid spacing, to resolve small spatial features (e.g., dykes, narrow channels)
  - Output requirements vary widely with the end-users

 $\implies$  Need for decentralized forecast systems to address local scales

# OPENCoastS: on-demand generation of estuarine 75 and coastal forecast systems

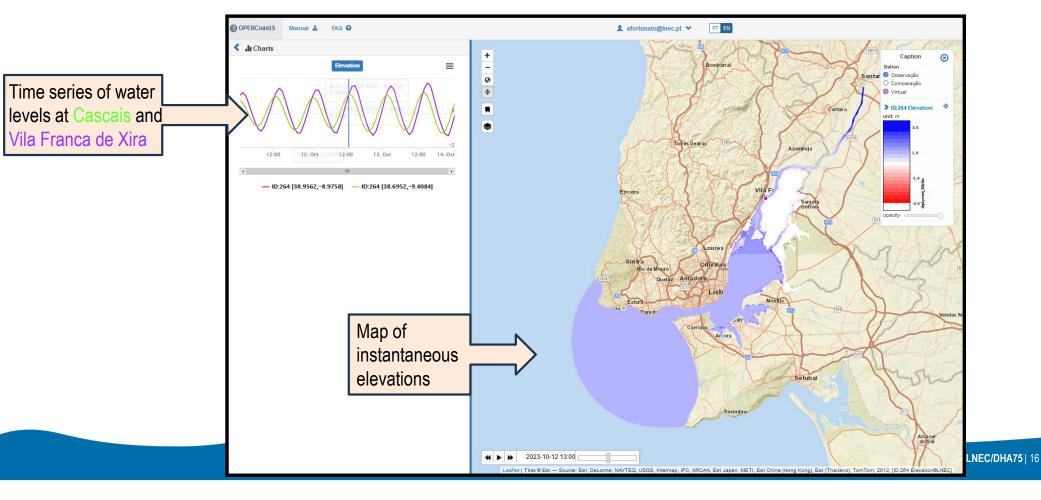
- Web portal to assemble on-demand coastal forecast systems for selected coastal areas
- Generates daily forecasts of water levels, wave parameters, 2D and 3D velocities, and 3D salinities, temperatures and water quality variables over the region of interest for 48 hours
- Based on numerical simulations of all relevant physical processes
- Services to deploy, manage, and visualize and download results
- Generation of 2D unstructured grids and vertical meshes





https://opencoasts.ncg.ingrid.pt; Oliveira et al., 2020, 2021

# Example: 2D forecast system for the Tagus estuary in OPENCoastS





# Take-home messages

- The problem
  - Estuarine margins are vulnerable because many large cities grow around estuaries
  - The hazard will keep on increasing due to climate change
  - Many estuaries will experience dramatic change associated to sea level rise
- The processes
  - Estuarine water levels are determined by fluvial, ocean and atmospheric processes
  - The interactions between these forcings can be non-linear
  - Portuguese legislation does not take all the main drivers into account
- The predictions
  - Large-scale ocean forecasts are now routinely produced by national and supra-national organizations, but small-scale (estuarine) forecasts should be performed by local institutions
  - OPENCoastS empowers users to generate their own forecast systems and provide a key component of Digital Twins
  - Simplifying the generation of forecasts paves the way to ensemble predictions, which will improve accuracy



# Acknowledgements

#### Colaborators

Alberto Azevedo Ana Rilo Anabela Oliveira Gonçalo Jesus Juan Ferreira João Rogeiro Margarida Liberato Marta Rodrigues Martha Guerreiro Paula Freire Ricardo Martins Xavier Bertin

#### Funding institutions

### Câmara Municipal de Vila Franca de Xira

Estudo Hidráulico e Hidrológico do Concelho de Vila Franca de Xira

#### **European Commission**

H2020 projects BINGO, EOSC-HUB, EGI-ACE

#### Fundação para a Ciência e a Tecnologia

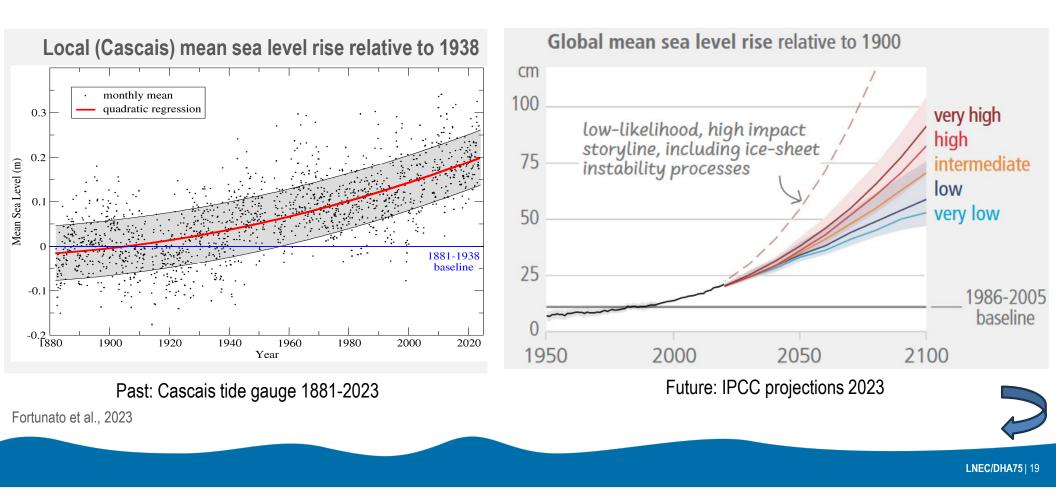
Projects MOLINES, MOSAIC.pt

#### Mercator Ocean International

**Project CONNECT** 

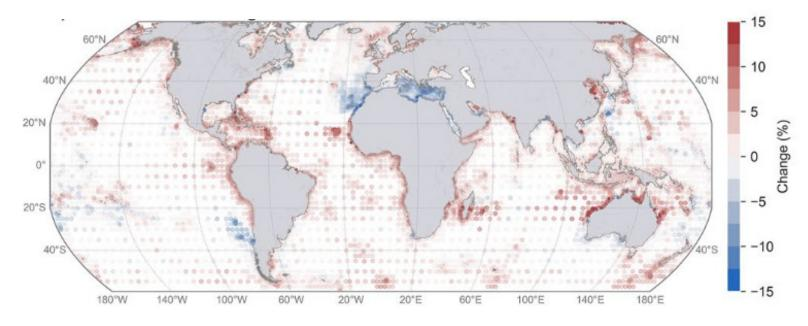


## Sea level rise





## Changes in storminess (extreme storm surge level)



Relative change in the extreme storm level with a 10-year return period between 2021-2050 and 1951-1980

Muis et al., 2023

